

FINAL REPORT					
OFFSHORE NAVIGATION (AUSTRALIA) PTY. LTD.					
PROJECT 1419					
WELL LOCATION SELENE-1 W795 FRANC REPORT DECEMBER, 1982 1 1 JUL 1983					
OIL and GAS DIVISION					

ADDENDUM 1

FINAL REPORT

OFFSHORE NAVIGATION (AUSTRALIA) PTY. LTD.

PROJECT 1419

FOR

PHILLIPS AUSTRALIAN OIL COMPANY

VICTORIA, AUSTRALIA

WELL LOCATION SELENE #1

DECEMBER 1982

OFTSHERE NAVILATION (AUSTRALIA) PTL. LTD.

TABLE OF CONTENTS

-

. . . .

i

Introduction	1
Field Operations Recap	2
General Information	5
Maxiran Calibration	7
Well Location Information	12
Basic Control	14
Personnel	16
Distribution	16
Base Station Descriptions and Plats	17
Area of Operations Plat	30

APPENDIX A - Daily Operations Logs APPENDIX B - The Maxiran Radiopositioning System

> DFFSHORE NAVIGATION (AUSTRALIA) PTV. LTD.

I. INTRODUCTION

Offshore Navigation (Australia) Pty. Ltd.(ONA), under contract to Phillips Australian Oil Company (PHILLIPS), employed a Maxiran Radiopositioning System to position the Drilling Vessel (D/V) DIAMOND M EPOCH on a location that was designated by PHILLIPS as:

1

OFFSHORE NAVIGATION (AUSTRALIA) PTV. LTD.

WELL LOCATION SELENE #1

The survey was conducted in Bass Strait, off the coast of Victoria, Australia. The well was located approximately 94 kilometers, at a bearing of Ol6°, from Cape Conran, Victoria.

The ONA base of operation was established at Bairnsdale, Victoria on 16 December 1982.

II. FIELD OPERATIONS RECAP

ONA personnel travelled to Melbourne on 16 December 1982. The Maxiran equipment necessary was air freighted from Perth to Melbourne, and arrived on 16 December. ONA Personnel and the Maxiran system then travelled to Bairnsdale, arriving on 16 December 1982.

The Maxiran system was calibrated on 17 December 1982 at Station Emerald (Offset). See "Maxiran Calibration" of this report for details.

On completion of the Maxiran calibration, the Maxiran base station equipment was transported to the three sites occupied to control the survey. Installation of the Maxiran base station equipment on these three sites began 17 December 1982, and was completed on 18 December 1982.

The ONA mobile operator and mobile equipment were transported to the Drilling Vessel (D/V) DIAMOND M EPOCH on 17 December, arriving on board the rig at 1900 hours that date. Installation of the Maxiran mobile equipment on board the D/V DIAMOND M EPOCH was completed on 18 December 1982.

> OFFSHORE NAVIGATION (AUSTRALIA) PTY. LTD.

II. FIELD OPERATIONS RECAP (continued)

Moving of the D/V DIAMOND M EPOCH from its position at Well Location HELIOS #1 was delayed due to weather. Towing of the D/V DIAMOND M EPOCH to Well Location SELENE #1 began at 0045 hours 22 December 1982. The D/V DIAMOND M EPOCH arrived in the location area, and the first anchor was dropped at 0805 hours 22 December. The anchors were secured, and drilling operations began at 1900 hours 25 December, 1982.

A final Maxiran reading was recorded at 09:30 hours 28 December 1982 after the 30-inch casing was cemented. The Maxiran system was released at 1100 hours 28 December 1982.

Dismantling of the Maxiran system began on 28 December 1982 and was completed on 29 December. The Maxiran system was packaged and shipped to the ONA office in Perth by surface freight on 30 December, and arrived at the ONA Perth, W.A. office at 1700 hours 31 December 1982.

> OFFSHORE NAVIGATION (AUSTRALIA) PTY. LTD.

II. FIELD OPERATIONS RECAP (continued)

The ONA mobile operator and one base operator was released from this survey on 29 December 1982. The two remaining ONA base operators were released on 30 December. The ONA party chief drove the truck containing the Maxiran system to Perth, and was released on his arrival in Perth on 31 December, 1982.

> OFFSHORE NAVIGATION (AUSTRALIA) PTY. LTD.

III. GENERAL INFORMATION

A. Maxiran frequencies used were:

Mobile Transmitter	441	MHz
Base Transmitter	429	MHz

- B. Satisfactory radiotelephone communications were maintained between the Maxiran stations on the frequencies of 4637.5 and 7840.0 (SSB) kilocycles.
- C. The Maxiran field data was turned over to Mr. J. Goodin, the PHILLIPS representative, on 28 December 1982. The final Maxiran position of the drill stem was computed by the ONA office in Perth.
- D. Three Maxiran base station installations were provided by ONA for this survey.
- E. Three Maxiran base station sites were occupied during this operation. They were:

STATION CAPE CONRAN (OFFSET) STATION NIGHTOUT STATION SEACOMBE (OFFSET)

> OFFSHORE NAVIGATION (AUSTRALIA) PTV. LTD.

III. GENERAL INFORMATION (continued)

F. The maximum range observed by the Maxiran system during this survey was 175 kilometers. Some difficulties were experienced in this survey in receiving Maxiran signals due to adverse weather conditions.

6

OFFSHORE NAVIGATION (AUSTRALIA) PTY. LTD.

G. The Maxiran mobile equipment was checked daily for proper delay setting. The delay setting was determined by a Maxiran Calibration conducted on 17 December 1982.

IV. MAXIRAN CALIBRATION

The Maxiran system was calibrated on 17 December 1982, prior to the commencement of the Well Location SELENE #1 survey. For this calibration, the Maxiran system was transported to Station Emerald (Offset), and the equipment installed at two markers at this site. The Maxiran mobile equipment was installed at the Station Emerald (Offset) marker, and the Maxiran base station equipment was installed at the calibration marker. The computed slope range of 1102.00 meters between the two markers, used to calibrate the system, were derived from a survey conducted by M.A. Nicholas and Associates.

The following pages consist of the field report of this calibration.

OFFSHORE NAVIGATION (AUSTRALIA) PTY. LTD.

MAXIRAN CALIBRATION REPORT

-			•			DATE: J	EC 17 1982	
MOBILE STATION						TATION		
LOCATION: EMERALD HILL OFF-SET				LOCATION: EMERALD HILL CALIBRATION				
OPERATOR: A. HOLGART				OPERATOR:	. BRIDG	ES		
UNIT		DEL	SERIAL No.	UNIT		DEL	SERIAL No.	
MONITOR	NM	1-01B	041	BEACON	NTL.	.01	075 CODE 3	
INERROGATOR	NT	7-01	012	CONTROL BOX	NCL	- 02	077	
AMPLIFIER	NTO	1-02	073	AMPLIFIER	NTU	-02	006	
A PLIFIER P/S	NCL	0-01	037	AMPLIFIER P/S	Neu	1-01	076	
PREAMP	SAL	1- 12	. 056	PREAMP	SAU	- 12	155	
Түре		YPE	LENGTH	COAX		'PE	LENGTH	
CAX	ANDI RG-89	24-58	74 / 33		AND RL-87	RE-58	76',	
		/PE	HEIGHT	ANTENNA	TΥ	'PE	HEIGHT	
	0	2	10'	ANTENNA	QUAD	L.P.Ls	10'	
			ITU AC	INPUT VOLTAGE			117v Ac	
T FREQUENCY				429	MHZ			
RX. FREQUENCY		429	MNZ	RX. FREQUENCY		441	MHZ	
R GAIN SETTING			RX. GAIN SETTING		AGC			
		~ SULLOY	WEATHER CONDIT	TIONS	WARM	SUNIN Y		
		\$ 26				1 26		
	<u></u>							

CESERVED RANGE IN CALIBRATE:	6.108 KM
COMPUTED SLANT RANGE:	
. MOBILE ZERO SETTING IS:	5.006 KM
OBSERVED RANGE IN OPERATE:	1.102 KM T
UBSERVED RANGE IN OPERATE.	1

TIME: 1120

SIGNED:

NOTES REGARDING CALIBRATION PROCEDURES:

1. All equipment will be allowed to warm up for at least 30 minutes prior to calibrating.

- 2. All readings entered hereon will be final readings for the item in question, not preliminary or intermediate readings.
- 3. Each report will be complete in itself. Do not refer to other reports for information.
- 4. Use the reverse side of this report for any additional comments deemed necessary or advisable for completeness and clarity.

MAXIRAN CALIBRATION REPORT

							C 17 191	
	MOBILE	STATION		BASE STATION				
LOCATION: EME	RALD	HILL	OFFSET	LOCATION: EME	RALD	HILL	CALIBRATION	
CERATOR: A.	Hogg	ART		OPERATOR: H.	BRID	C-E-S		
UNIT		DEL	SERIAL No.	UNIT	мо	DEL	SERIAL No.	
MONITOR	NM	M-01B	041	BEACON	NT	.01	075 CODE 3	
ITERROGATOR	NTI	1-01	012	CONTROL BOX	NC	1-02	077	
AMPLIFIER	NTO	1- 02	073	AMPLIFIER	NTU	1-02	006	
APLIFIER P/S	NCL)-01	037	AMPLIFIER P/S	NCI	10-01	076	
PREAMP	SAU	1-12	056	PREAMP	SAL	2-12	155	
	יד	(PE	LENGTH	COAX		/PE	LENGTH	
B AX		16W5 RG-58	74,		RC-8 4	26-58	74 ,	
	1	PE	HEIGHT	ANTENNA	דע	(PE	HEIGHT	
	QUAD	L.P.Ls	10'		QUAD	L.P.Ls	10'	
		11	7v AC	INPUT VOLTAGE		1	7, AC	
K. FREQUENCY		441	MHZ	TX. FREQUENCY		429	M1+ Z	
BX. FREQUENCY		629	MHZ	RX. FREQUENCY 441 MM		MHZ		
K. GAIN SETTING	K. GAIN SETTING AC-C			RX. GAIN SETTING	1	AGC		
		SULLAY	WEATHER CONDIT	TIONS	WARA	SUNNY		
		226	ໍເ			2		

SERVED RANGE IN CALIBRATE:	<u>6.110</u> км	
OMPUTED SLANT RANGE:	•	
MOBILE ZERO SETTING IS:		
BSERVED RANGE IN OPERATE:	1 109	TIME: 1125
	Γ.	
		•1

SIGNED:

NOTES REGARDING CALIBRATION PROCEDURES:

1. All equipment will be allowed to warm up for at least 30 minutes prior to calibrating.

2. All readings entered hereon will be final readings for the item in question, not preliminary or intermediate readings.

3. Each report will be complete in itself. Do not refer to other reports for information.

4. Use the reverse side of this report for any additional comments deemed necessary or advisable for completeness and clarity.

MAXIRAN CALIBRATION REPORT

DATE: DEC 17 1982							
MOBILE STATION					BASE S	STATION	
LOCATION: EMERALD HILL OFFSET				LOCATION: EMERALD HILL CALIBRATION			
	-	44ART		OPERATOR: H.			
UNIT		DEL	SERIAL No.	UNIT	I	DEL	SERIAL No.
MINITOR	NMN	-01B	OUI	BEACON	NTI	-01	075 CODE 3
INTERROGATOR		-01	009	CONTROL BOX	NCI	-02	077
APLIFIER	NTL	1-02	073	AMPLIFIER	NTL	1-02	006
AMPLIFIER P/S		J - 01	037	AMPLIFIER P/S	NCL	2-01	076
PREAMP	SAL) - 12	056	PREAMP	SAL	1-12	155
	ТҮРЕ		LENGTH	COAX	TYPE		LENGTH
COAX	AL-18	RG-58	74,		ANDREWS RE-8986-58		74,44
		YPE	HEIGHT	ANTENNA	1	/PE	HEIGHT
ANTENNA	QUA	D L.P.Ls	10'	ANTENNA	QUAD	L.P.Ls.	10'
IN UT VOLTAGE		115	tu Ac	INPUT VOLTAGE		117.	I AC
TX. FREQUENCY				429 400	MHZ		
R FREQUENCY			MITZ	RX. FREQUENCY		441 MHZ	
RX. GAIN SETTING ACC			RX. GAIN SETTING	3	AGC	·	
			SUNNY	WEATHER CONDI	TIONS	WARM	SULINY
		1 2				-2- 26°C	
· · · · · · · · · · · · · · · · · · ·							

SERVED RANGE IN CALIBRATE:		<u>6.110</u> км	
COMPUTED SLANT RANGE:		1.102 KM	
OBILE ZERO SETTING IS:		5.008 KM	
DBSERVED RANGE IN OPERATE:		1.102 KM TIME: 113	3
	0101155	atom -	:

NOTES REGARDING CALIBRATION PROCEDURES:

- 1. All equipment will be allowed to warm up for at least 30 minutes prior to calibrating.
- 2. All readings entered hereon will be final readings for the item in question, not preliminary or intermediate readings.
- 3. Each report will be complete in itself. Do not refer to other reports for information.
- 4. Use the reverse side of this report for any additional comments deemed necessary or advisable for completeness and clarity.

MAXIRAN CALIBRATION REPORT

	DATE: DEC 17 1982							
	MOBILE	STATION			BASE S	TATION		
LOCATION: EMT	ERALD	HILL	offset	LOCATION: EMERALD HILL CALIBRATIO				
O RATOR: A. HOGGART				000001000	BRIDO		· · · · · · · · · · · · · · · · · · ·	
UNIT		DEL	SERIAL No.	UNIT		DEL	SERIAL No.	
NITOR	NM	M-01B	041	BEACON	NTL	01	075 CODE3	
INTERROGATOR	NTA	1-01	009	CONTROL BOX	NC	L-02	077	
	NTL	1-02	073	AMPLIFIER	NTL	2-02	006	
AMPLIFIER P/S	NC	0-01	037	AMPLIFIER P/S	NC	0-01	076	
PREAMP	SAL	1-12	056	PREAMP	SA	v - 12	155	
		YPE	LENGTH	COAX	יד	/PE	LENGTH	
	AN1 R6-8 4	RG-58	74,		R6.84	R4-58	43'	
	1	YPE	HEIGHT	ANTENNA	רד	PE	HEIGHT	
ANTENNA	Or	าพเ	10'		QUAD	L.P.Ls	10 '	
			117 U AC	INPUT VOLTAGE		11	7 V AC	
TX. FREQUENCY		441+	142	TX. FREQUENCY		44	MHZ	
R. FREQUENCY				429	MHZ			
RA. GAIN SETTING ACC			RX. GAIN SETTING	}	AGC			
		SUNNY	WEATHER CONDIT	TIONS	WARM	WARM SUNNY		
	· · · · · ·	-2 2				2 26		
· •								

SERVED RANGE IN CALIBRATE:		6.084 KM
COMPUTED SLANT RANGE:		1.102 KM
AOBILE ZERO SETTING IS:		4.982 KM
OBSERVED RANGE IN OPERATE:		1.102 KM TIME: 1207
	SIGNED.	adding A sector

NOTES REGARDING CALIBRATION PROCEDURES:

1. All equipment will be allowed to warm up for at least 30 minutes prior to calibrating.

- 2. All readings entered hereon will be final readings for the item in question, not preliminary or intermediate readings.
- 3. Each report will be complete in itself. Do not refer to other reports for information.
- 4. Use the reverse side of this report for any additional comments deemed necessary or advisable for completeness and clarity.

يحاجبه والنابع إباله

11

.

:,

V. WELL LOCATION INFORMATION

The following information pertains to the positioning of the D/V DIAMOND M EPOCH on Well Location SELENE #1.

Coordinates of the desired location were obtained from PHILLIPS as:

Latitude 38°37'24"97 S N = 5,723,998 meters Longitude 148°26'11"51 E E = 625,051 meters

The D/V DIAMOND M EPOCH was secured on location, and the following final Maxiran ranges were recorded at 1400 hours 27 December 1982, with the Maxiran mobile equipment installed on board the rig:

Sta. C. Conran (Off) to mob. ant.94.099 kilometersSta. Nightout to mobile antenna174.620 kilometersSta. Seacombe (Off to mob. ant.100.891 kilometers

At the time these final Maxiran ranges were recorded, the drill stem was 28 meters, at a bearing of 104° True, from the Maxiran mobile antenna.

> OFFSHORE NAVIGATION (AUSTRALIA) PTY. LTD.

V. WELL LOCATION INFORMATION

FINAL COMPUTED COORDINATES - WELL LOCATION SELENE #1: (Drill stem)

(continued)

Latitude 38°37'25".16 S N = 5,723,992 meters Longitude 148°26'11".37 E E = 625,048 meters Least square adjusted tie = .11 meter From desired to final position = 6.8 m. @ 210.029° True

The final coordinates of the drill stem were derived by applying a propagation factor of .99993, and the reported offset and bearing, to the final Maxiran ranges recorded.

Coordinates of the desired and final position are expressed in the Universal Transverse Mercator Projection, Australian National Spheroid of Reference, Zone 55, Central Meridian 147° East, AUSTRALIAN GEODETIC DATUM.

VI. BASIC CONTROL

Coordinates of the three Maxiran base stations, occupied to control this survey, were obtained from the ONA Basic Control files. Coordinates of Station Emerald (Offset), occupied to calibrate the Maxiran system, was obtained from a M.A. Nicholas and Associates survey.

Universal Transverse Mercator Projection Australian National Spheroid Zone 55 Central Meridian 147° East AUSTRALIAN GEODETIC DATUM

STATION CAPE CONRAN (OFFSET):

Latitude $37^{\circ}48'29"33$ S N = 5,814,047 meters Longitude 148°43'46"56 E E = 652,255 meters Elevation 43 meters The Maxiran tower was OFFSET 30 meters, at a bearing of 200° True, from the Station Cape Conran marker.

STATION NIGHTOUT:

Latitude 38°54'29"93 S N = 5,693,244 meters Longitude 146°27'37"03 E E = 453,205 meters Elevation 229 meters

STATION SEACOMBE (OFFSET):

Latitude $38^{\circ}07'58".73 \text{ S}$ N = 5,779,314 meters Longitude $147^{\circ}27'51".47 \text{ E}$ E = 540,690 meters Elevation 28 meters The Maxiran tower was OFFSET 23 meters, at a bearing of 355°, from the Station Seacombe marker.

> OFFSHORE NAVIGATION (AUSTRALIA) PTY. LTD.

VI. BASIC CONTROL

STATION EMERALD (OFFSET):

Latitude	37°48'48"60	S	N	=	5,814,632	meters
Longitude	147°42'00"03	Ε	E	=	561,615	meters
Elevation	70 meters		*		5. 	

OFFSHORE NAVIGATION (AUSTRALIA) PTY. LTD.

VII. PERSONNEL

NAME	POSITION
Bridges, H.	Party Chief
Hoggart, A.	Mobile Operator
Smith, G.	Base Operator
Walsh, S.	Base Operator
Wells, G.	Base Operator

VIII. DISTRIBUTION

Phillips Australian Oil Company 23rd Floor, City Centre Tower 48 St. Georges Terrace Perth, W.A. 6000 AUSTRALIA

Four copies

Offshore Navigation, Inc. Post Office Box 23504 Harahan, Louisiana 70183 U.S.A.

Two copies

Offshore Navigation (Australia) Pty. Ltd. Post Office Box 291 Cloverdale, W.A. 6105 AUSTRALIA

One copy

OFFSHORE NAVIGATION (AUSTRALIA) FTY. LTD.

STATION: CAPE CONRAN (OFFSET)

LOCATED: Station Cape Conran is located on the southeastern corner of Gippsland, Victoria, Australia, approximately 34 kilometers southeast of Orbost.

> The station site is located at the highest lookout in the area. The terrain is fairly flat, and covered with small 1-foot high bush. The open sea is approximately one-half mile from the station.

ACCESS:

From Orbost, follow the road through Marlo, a small built up area, to Cape Conran, a distance of approximately 5 miles from Marlo. After passing Marlo, you will come to a fork in the road. Turn right at this fork, and drive on a gravel road for approximately one-half mile to a boat ramp and lighthouse. Before reaching the boat ramp or lighthouse, a sand track will be seen on the left. Turn left onto this sand track to a round about. You will notice two galvanized pipes inside the round about. This identifies the station site. This track to the station is a small narrow sand track, and has been used as a stopping place for tourists due to it being the highest lookout in the area.

MARKER:

The station marker consists of a brass plate at ground level. The two galvanized pipes, which protrude 2 feet above ground level, are on either side of the marker. The brass plate is inscribed "GEODETIC SURVEY VICTORIA - TRIANGULA-TION STATION".

During the December 1982 Well Location SELENE #1 survey, the Maxiran tower was OFFSET 30 meters, at a bearing of 200° True, from the station marker. This OFFSET position was marked by a star stake at ground level, with the tower connector bolted to the star stake. Coordinates listed in this description are for the OFFSET position.

> OFFSHORE NAVIGATION (AUSTRALIA) PTY. LTD.

STATION:

CAPE CONRAN (OFFSET) (continued)

GENERAL: Food, fuel and water can be obtained in Orbost, Bairnsdale, or Marlo. If camping equipment needs to be purchased, it is best to make this purchase in Bairnsdale.

This station site can become very cold during the winter months.

A 30-foot tower was erected at this station, the minimum height required to clear surrounding obstructions. Clear vista is from 180° to 270°. Star stakes were used to secure the tower.

The station site is located on Crown land. Permission to occupy the site must be obtained from Crown Land and Survey Department, Bairnsdale, Mr. Jim Bennett, telephone 051-523975

ELEVATION: 43 meters

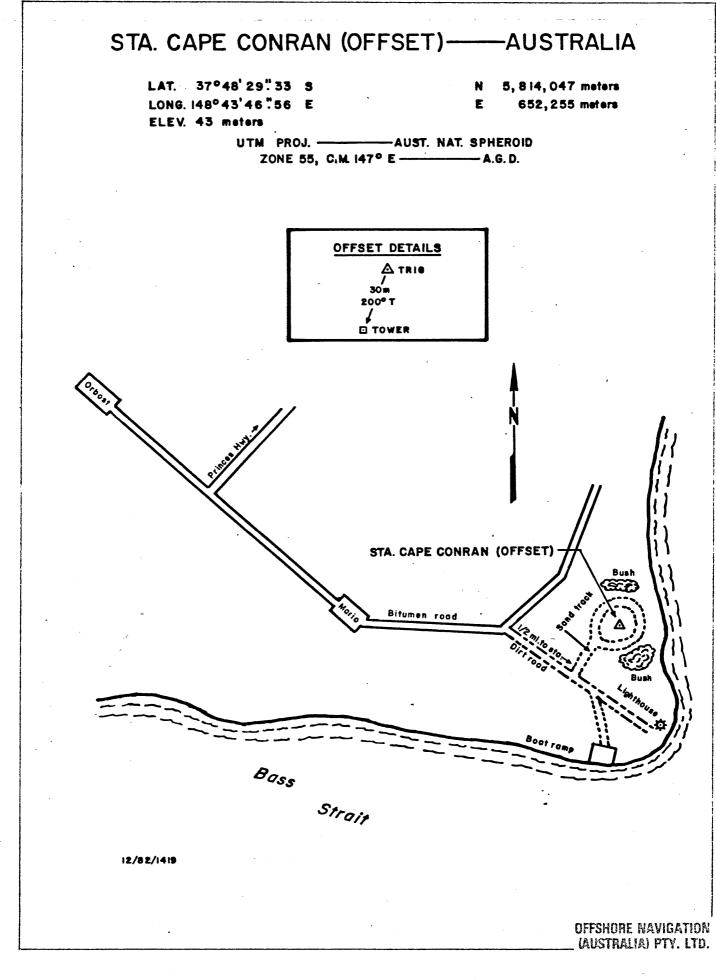
SKETCH:

See next page.

UTM PROJECTION, AUSTRALIAN NATIONAL SPHEROID ZONE 55, C.M. 147° EAST -----A.G.D.

Lat. $37^{\circ}48'29"33$ S N = 5,814,047 meters Long. 148°43'46"56 E E = 652,255 meters

> OFFSHORE NAVIGATION (AUSTRALIA) PTY. LTD.



STATION: NIGHTOUT.

LOCATED:

Station Nightout is located in the northeast corner of Wilsons Promontory, Victoria, Australia.

The station site is located on the summit of a hill. The marker is surrounded by a few small rocks and 18-inch high scrub. The hill slopes away on all sides. There are hills of less elevation to the south, east, and northeast of the station. The Verever Ranges are about 5 kilometers away, and Mount Roundback is about 1.5 kilometers north-northwest of the station. Sealers Cove is about 11 kilometers from the station, at a bearing of 175° to 180°.

ACCESS: Access to this station is by helicopter only. All vehicular traffic is prohibited in this area. The helicopter transported personnel and equipment from Welshpool to the site. The area at the station site is fairly flat with a slight slope to the west and is quite suitable for helicopter landing.

MARKER: The station marker consists of a brass Department of Lands and Surveys Triangulation marker, set in a 6-inch square block of concrete that is flush with the ground. Two 1-1/2-inch galvanized iron pipes, standing 24 inches high, are set on either side of the marker. The pipes are painted blue and orange. See Sketch for references to this marker.

Food, fuel, water, and food is available in Welshpool.

A 35-foot tower was erected at this site. A minimum tower height of 10 feet would be required to clear surrounding obstructions. Clear vista is from 030° to 165°. Star stakes were used to secure the tower.

> OFFSHORE NAVIGATION (AUSTRALIA) PTY. LTD.

(continued)

The station site is on land that is owned by the National Parks, Victoria. Permission to occupy the station must be obtained from the Director of National Parks, Mr. Don Saunders, 240-250 Victoria Parade, Melbourne, telephone 03-6514111. The Wilsons Promotory contact is Mr. Ray Leivers of National Parks, Wilsons Promotory (South Gippsland), telephone 822796. A \$1000.00 bond had to be submitted to the National Parks to occupy the station.

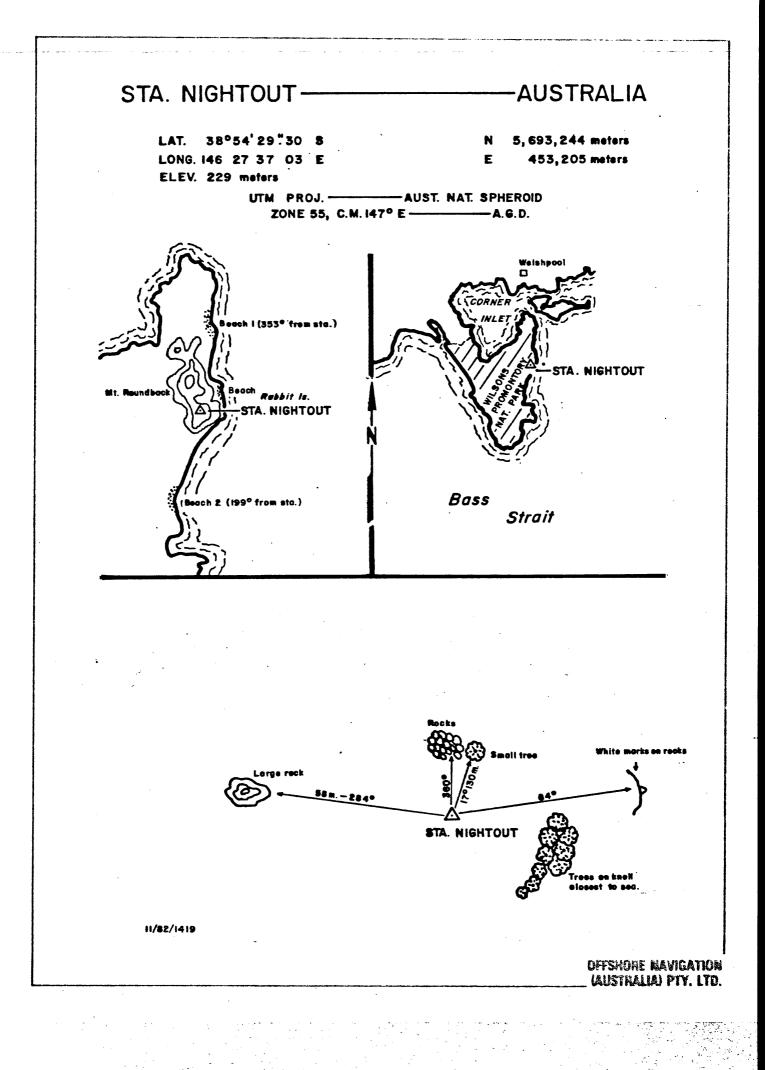
ELEVATION: 229 meters

SKETCH: See next page.

UTM PROJECTION, AUSTRALIAN NATIONAL SPHEROID ZONE 55, C.M. 147° EAST -----A.G.D.

Lat. $38^{\circ}54'29"93$ S N = 5,693,244 meters Long. $146^{\circ}27'37"03$ E = 453,205 meters

> OFFSHORE NAVIGATION (AUSTRALIA) PTV. LTD.



STATION:

SEACOMBE (OFFSET)

LOCATED:

Station Seacombe is located approximately 12 kilometers south of the township of Lock Sport, Victoria, Australia. The station site is located on a small hill, with gently sloping sides. The ground at the station is hard packed sand. Plant life in the surrounding area consists of 10 to 15-foot high trees and brush. The surrounding country side is similar, with trees reaching a height of 25 to 30 feet. The land to the south, west, north, and northeast is flat to the horizon. Lake beds, approximately 1/4 mile in distance, can be seen to the southeast of the The lake beds lie in a strip of land site. known as "90-Mile Beach". The sea lies beyond this strip of land. "Ninety-Mile Beach" is relatively low land. With the exception of the rise on which the station is located, there seems to be no other feature in the area which can distinguish the site.

ACCESS: From Yarram, Victoria, drive south on the Gippsland Highway towards Sale to Longford. On reaching the entrance to Longford, turn off towards Dutson and Golden Beach. Turn left towards Lock Sport and Seacombe, approximately 26 kilometers past Longford. Drive 12.5 kilometers on this road to track on the right hand side of the road that is sign-posted "Trig Mark". This sign can be easily missed, as it is partly obscured by bush. Turn onto this track, and follow the track until you pass a cleared area for a pipe line. Go beyond this pipe line crossing to a point where another track will be seen on the right. turn right onto this steep track and follow it to its end and the station marker. A four-wheel drive vehicle is required to reach this station.

MARKER:

The station marker is located on a 10-foot diameter sand mound, approximately 3 feet above surrounding levels. The trig marker consists of

> OFFSHORE NAVIGATION (AUSTRALIA) PTY, LTD.

SEACOMBE (OFFSET)

a 6-inch square block of concrete, with a 4-inch diameter bronze plaque embedded in its center. The bronze plaque is inscribed "GEODETIC SURVEY VICTORIA - 69104 - TRIANGULATION STATION". A 10-foot high steel tubular quadrupod is located over the marker. Two 2-foot diameter black steel discs are mounted vertically on top of the quadrupod.

During the December 1982 Well Location SELENE #1 survey, the Maxiran tower was OFFSET 23 meters, at a bearing of 355°, from the station marker. This OFFSET position was marked by a star stake at ground level, with the tower connector bolted to the star stake. Coordinates listed in this description are for the OFFSET position.

GENERAL:

The town of Lock Sport is located northeast of the station, 10 kilometers away along the hard top road. This is a small town that caters to private boats. The town has a couple of gas stations, which also serve as local stores. The Shell Station, located at the entrance to Lock Sport, is probably the best station for sup-In addition to fuel supplies, vegetaplies. bles, canned and frozen foods, cooking gas, water, reading material, hardware and tools can be purchased at this station. The station is also equipped to perform minor vehicle repairs, including welding. There is also a post office and marina located in Lock Sport. No local labor could be found in the area.

The station site is located on the Gippsland Lakes National Park. Permission to occupy the site was obtained from Mr. Gordon Godsack of the National Parks, telephone 051-460278. A \$1000.00 bond was submitted to the National Park to occupy the station.

It is imperative that the site be kept clean. Garbage and old oil should be disposed of at the garbage dump, 2 kilometers from Lock Sport, and 8 kilometers from the turnoff to the site.

> OPFSHORE NAVIGATION (AUSTRALIA) PTY. LTD.

SEACOMBE (OFFSET) (continued)

Toilet facilities are available at Seacombe, 4.5 kilometers southwest of the site, and their use should be encouraged. The site area is also vulnerable to fire. The brush is dry and of an oily nature.

Flies, mosquitoes and sand flies are present at this station. Personnel are well advised to have a supply of repellant on hand. Warm clothing is a must, as nights at this site are very cold.

A 30-foot tower was erected at this site. A minimum height of 20 feet is required to clear surrounding obstructions. Clear vista is from 040° to 260°. Star stakes were used to secure the tower.

ELEVATION: 28 meters

SKETCH:

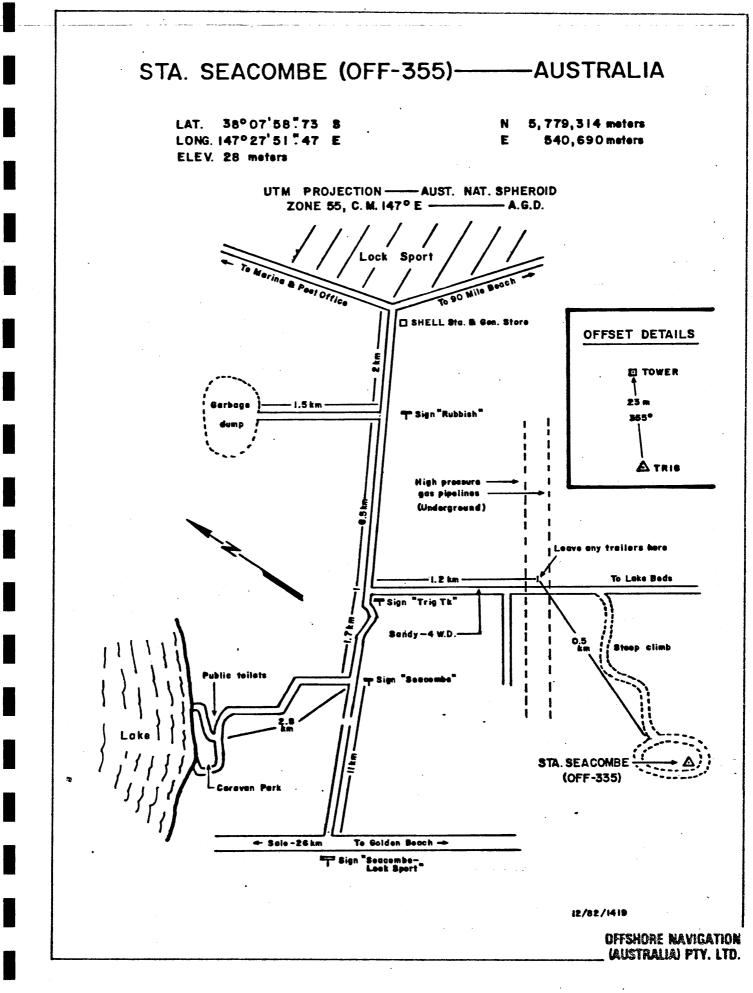
See next page.

Coordinates of the station markers were obtained from a Department of Crown Lands and Survey, Victoria summary sheet.

UTM PROJECTION, AUSTRALIAN NATIONAL SPHEROID ZONE 55, C.M. 147° EAST - - A.G.D.

Lat. $38^{\circ}07'58"73$ S N = 5,779,314 meters Long. $147^{\circ}27'51"47$ E E = 540,690 meters

> OFFSHORE HAVIGATION _ (AUSTRALIA) PTV. LTD.



STATION:

EMERALD (OFFSET)

LOCATED:

Station Emerald (Offset) is located on Emerald Hill, approximately 9 kilometers northeast of Bairnsdale, Victoria, Australia.

ACCESS:

From the Marlin Motel in Bairnsdale, travel east towards Lakes entrance. Set the vehicle's odometer to 0.00 kilometer at the bridge just outside of Bairnsdale. Drive to 1 kilometer and a fork. Take the left fork to Lakes Entrances, and turn left onto Cummins Road at 5.2 kilometers. Cummins Road will be seen just before a railroad crossing. Follow Cummins Road to 6.5 kilometers and a "T" junction. Turn left, and follow the road to a gate at 7.1 kilometers. Turn into this gate, and the station marker will be located along the fence line. This is the location of the Offset marker.

A calibration marker is also established at this site. This calibration marker is 1102.1 meters, at a bearing of 319° Magnetic, from the Offset marker.

To reach the calibration marker, remain on the road at 7.1 kilometers, and drive to a second "T" junction at 8.0 kilometers. Turn left at this junction, and follow this road to 8.8 kilometers, where a cow shed will be to the right of the road, and a gate on the left hand side. The calibration point is located near this gate. See Sketch for details.

MARKER:

The offset marker consists of a 1-1/2-inch brass pipe set in concrete, with a galvanized plug.

The calibration marker consists of a star stake embedded in the ground, and set in concrete.

> OFFSHORE NAVIGATION (AUSTRALIA) PTY. LTD.

STATION:

EMERALD (OFFSET) (continued)

GENERAL: All necessary supplies and labor are available in Bairnsdale.

This station was occupied during October 1982 only to calibrate the Maxiran system between the offset and calibration markers. A 10-foot tower was erected adjacent of the two markers for this calibration. Star stakes were used to secure the towers.

The station site and markers are on land owned by Mr. Paul Needham. Permission must be obtained from Mr. Needham to occupy the sites. His telephone number is 52-5347.

ELEVATION: 70 meters (Offset) marker

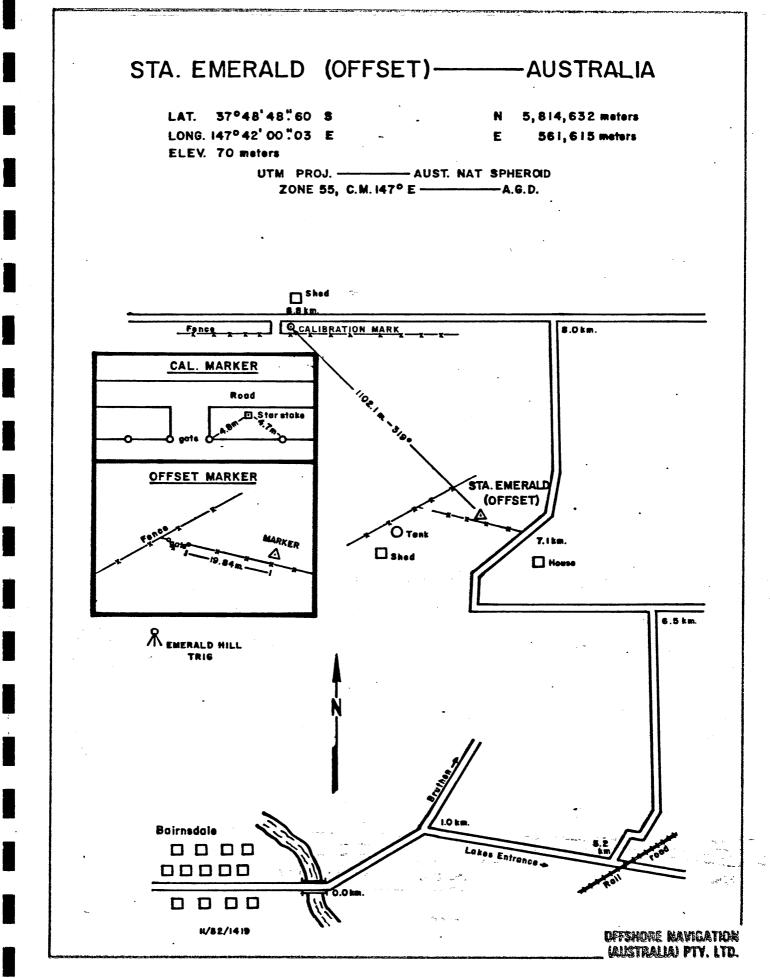
SKETCH: See next page.

Coordinates of the offset marker were obtained from a M.A. Nicholas and Associates summary sheet. No coordinates are published for the calibration marker.

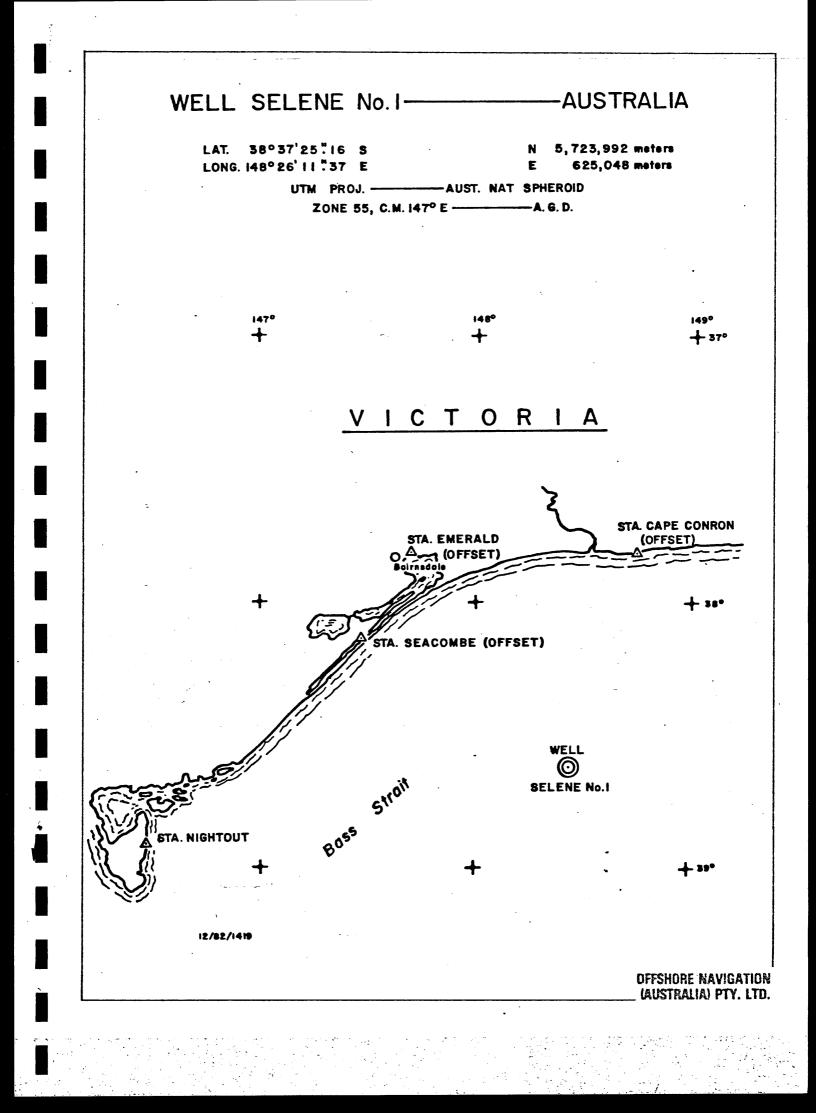
UTM PROJECTION, AUSTRALIAN NATIONAL SPHEROID ZONE 55, C.M. 147° EAST - - A.G.D.

Lat. $37^{\circ}48'48".60 \text{ S}$ N = 5,814,632 meters Long. $147^{\circ}42'00".03 \text{ E}$ E = 561,615 meters

> OFFSHORE NAVIGATION (AUSTRALIA) PTY. LTD.



. . . .



APPENDIX A

- -

1.1.4

DAILY OPERATIONS LOGS

Untry AUSTRALIA Prospect VIC / PIS Stepback Stepback AMPLIFIER ANTENNA OVER	`					PERATION				
Display PH:LLIPS Paddia Padd								Client		
Concern PHILLICS Freesons 784.6.0. Kirtz Intry AUSTRALIA Area VIC. P.18 Stepset Dois Point Intry AUSTRALIA FREQUENCY INTERROGATOR MONITOR AMILIER ANTENNA SYSTE Station 441 MHZ O O9 OU1 O73 WHIP Position Operator Frequency Baseon Control Box Amplifier Code NIGHTOWT G. Smith 429 and O64 122 035 \$5 SEA COMBRAN C. WELLS 429 and O64 033 \$1 IGNTOWT G. Smith 429 and O64 077 O16 3 CONBRAN C. WELLS 429 and O64 033 \$1 IGNTOWT G. MALSH 419 and O67 077 016 3 CONBRAN C. WELLS 429 and O667 077 016 3 CONBRAN C. WELLS 429 and O667 077 016 3 CONBRAN C. WELLS System Usel For 016 020 033 \$1 Time Dn Time Dn Total System Visel For 100 100 100 O/T Requested By <td>mber</td> <td>ie D.<u>E.C.</u></td> <td></td> <td></td> <td></td> <td></td> <td></td> <td>Party Number</td> <td>GLE</td> <td>JE Nº I</td>	mber	ie D. <u>E.C.</u>						Party Number	GLE	JE Nº I
Mobile MONITOR AMPLIFIER ANTENNA SYSTE Sation 441 MHZ 009 011 073 WHIP Position Operator Frequency BASE STATIONS Amplifier Code Michart Own C Smith 429mit 064 19.2 035 #5 DEAG Smith 429mit 064 19.2 035 #5 DEAG Smith 429mit 064 077 016 3 CONRAN G. WELLS 429mit 064 033 \$1 ORRAN G. WELLS 429mit 064 033 \$1 Time On Time Off Requested By System Used For 000 033 \$1 O/T Requested By Total System - Hours Operation for Client 24 15 15 O/T Requested By Total System - Hours Operation for Client 24 15 From To Hours Lost Reason(s) If Operation Log & Remarks 1000 State State 1900 MCB PP GRU PMACAT AB EMALTION STATIENCS EGIAL SCALLSCALT AB EMALTION Scale S STATIENCS EGIAL SCALLSCALT AB EMALTION <td>Company</td> <td>Area/</td> <td></td> <td></td> <td>pany</td> <td>PHILLIP</td> <td></td> <td>Radio</td> <td></td> <td></td>	Company	Area/			p any	PHILLIP		Radio		
Station 441 MHZ 009 001 00 ANPLIFIER ANTENNA SYSTE Station 441 MHZ 009 001 073 WH.P BASE STATIONS Position 0.0perator Frequency BASE STATIONS MIGHTONT C. SMITH 429 AND 064 122 035 \$5 SEA CONTRES. WALSH 429 AND 064 027 016 3 CONTRANS C. WALSH 429 AND 064 027 016 3 CONTRANS C. WALSH 429 AND 064 027 016 3 CONTRANS C. WALSH 429 AND 064 020 33 \$1 Time 00 Time 0H Requested By System Used For 1000 1215 J. CODINS CALIBRATIONS O/T Requested By Total System Hours Operation for Client 2h 15 M From To Hours Lost Reason(s) COPERATING TIME From To Hours Lost Reason(s) COPERATING TIME From To Hours Lost Reason(s) COPERATING TIME From To HOURS BEFING BET AND LOST TIME From To HOURS BEFING BET AND LOST TIME From To HOURS BEFING BET AND LOST TIME From To HOURS CALIBRATIONS AND CALIBRATIONS LOSS. STATIPALS BEING BET AND CALIBRATIONS COMMENDER SPP. SET AND AND CALIBRATIONS MARTING TIME HISTORY AND CALIBRATIONS FOR MORE SPP. SET AND AND CALIBRATIONS COMMENDER SPP. SET AND AND CALIBRATIONS COMMENDER SPP. SET AND AND CALIBRATIONS COMMENDER SPP. SET AND	tobile FREQUEN	9Prospe	INTERPOCA	<u> </u>	St	epback				*** ** *** *** *** * ** *** * * * * * *
Position Operator Frequency Base Stations Control Box Amplifier Code Nic ur ou T G. Smith 429-mt Ocit 122 035 #5 SEA Contac S. WALSH 429-mt Ocit 077 Old 3 CONRAN .G. WALSH 429-mt Ocit 077 Old 3 CONRAN .G. WALSH 429-mt Ocit 077 Old 3 \$ CONRAN .G. WALSH 429-mt Ocit 014 3 \$ Time Dn Time Off Requested By System Used For \$				UR					ANTE	NNA SYSTEN
Position Operator Frequency Bescon Control Box Amplifier Code NIGNT ONT G. S., NITH 429 res. OG4 122 035 \$5 SEA COMBIC S. WALSH 429 res. OG2 077 OI (6 3 CONRAN G. WELLS 429 res. OO (2 077 OI (6 3 CONRAN G. WELLS 429 res. OO (2 040 035 \$1 Time On Time Off Requested By System Used For 000 1215 J. GOO 140 035 \$1 O/T Requested By Total System Hours Operation for Client 2A 15 me From To Hours Lost Reson(s) 15 me If Operations Log & Remarks ICON MARK AS Ref. Call BAATION Legits If Operations Log & Remarks ISCALLS/BATION AS Ref. Call BAATION Legits STATIONS AS Ref. Call BAATION Legits S If Operations Log & Remarks ISCALLS/BATION					and the second se		073)	W	110
MIGNITONT G. SMITH 429 mm 064 122 035 #5 SEA COMBE S. WALSH 429 mm 067 077 016 3 CONRAN G. WGLLS 429 mm 006 040 033 \$1 OPERATING TIME OPERATING TIME 006 040 033 \$1 Time On Time Off Requested By System Used For 000 1215 \$1 GOD IN CAUBRATION O/T Requested By Total System - Hours Operation for Client 24 15 mm O/T Requested By Total System - Hours Operation for Client 24 15 mm From To Hours Lost Reason(a) 14 15 mm From To Hours Lost Reason(a) 14 15 mm IPOP 13.15 Craus BRATION As Reason(a) 15 mm IPOP 13.15 Craus BRATION As Reason(a) 16 Mm IPOP 13.15 Craus BRATION As Reason(a) 16 Mm IPOP S STATI BLAS BEAUS SEAUS <td>Position</td> <td></td> <td>Operator</td> <td>Frequ</td> <td>ency</td> <td></td> <td>Control Box</td> <td>Ampli</td> <td>lier</td> <td>Code</td>	Position		Operator	Frequ	ency		Control Box	Ampli	lier	Code
SEA COMBE S. WALSH 429mm 067 077 016 3 PNRAN G. WGLS 429mm 006 040 033 \$1 Time On Time Off Requested By System Used For 000 010 033 \$1 Time On Time Off Requested By System Used For 000 010 033 \$1 O/T Requested By Total System - Hours Operation for Client 2.4 15 O/T Requested By Total System - Hours Operation for Client 2.4 15 From To Hours Lost Reason(s) Image: Prove - 13-15 CALISBATION As Reason(s) Image: Prove - 13-15	NIGHTOUT	G.	SMITH	429	9	0(1)	199			1
CONRAN C. Ways 429mm 006 040 033 51 OPERATING TIME Time ON Time OH Requested By System Used For 1000 1215 J. GOOD IN CALIBRATION O/T Requested By Total System - Hours Operation for Client 2A 15 m O/T Requested By Total System - Hours Operation for Client 2A 15 m LOST TIME From To Hours Lost Reason(s) COPERATING TIME From To Hours Lost Reason(s) COPERATION AS RES. CALIBRATION LOSS. STATIONS EDG & Remarks 1000 MoB 2PP S GOUSPACE BET. 1900 MoB 2PP S GOUSPACE MASTION AS RES. CALIBRATION LOSS. STATIONS EDG & REMARKS COMMENDED & GOUSPACE MASTION AS RES. CALIBRATION LOSS. STATIONS EDG & REMARKS COMMENDED & COMMENT AS RES. CALIBRATION LOSS. STATIONS EDG & REMARKS COMMENDED & COMMENT AS RES. CALIBRATION LOSS. STATIONS EDG & REMARKS COMMENDED & COMMENT AS RES. CALIBRATION LOSS. STATIONS EDG & REMARKS COMMENDED & COMMENT AS RES. CALIBRATION LOSS. STATIONS EDG & REMARKS COMMENDED & COMMENT AS RES. CALIBRATION LOSS. STATIONS EDG & REMARKS COMMENDED & COMMENT. AS REAR AS	SEA COMBE			4		•				
OPERATING TIME Time On Time Off Requested By System Used For 1000 1215 J. GOOD IAL CALIBRATION 0/T Requested By Total System - Hours Operation for Client 2A. 15 ~ 0/T Requested By Total System - Hours Operation for Client 2A. 15 ~ 0/T Requested By Total System - Hours Operation for Client 2A. 15 ~ LOST TIME From To Hours Lost Reason(s) of Operations Log & Remarks IOOO - 12.15 C-ALIBRATION AS. RES. CALIBRATION IOOO - 12.15 STATIONS AS RES. CALIBRATION STATIONS OPERATION AS RES. CALIBRATION IOOO MOB OPPO S STATIONS AS REP. S IMSTIGET AS READ "CREAT" State S ISOM CARE OF S CALIBRATION STATION AS REP. S CALIBRATION CALIBRATION ISOM CARE OF S		1								
Time On Time Off Requested By System Used For 1000 12.1 \$\overline\$ J. COD IN CALIBRATION 0/T Requested By Total System - Hours Operation for Client 2A 0/T Requested By Total System - Hours Operation for Client 2A From To Hours Lost Reason(s)								05	5	DI
Time On Time Off Requested By System Used For 1000 12.1 \$\overline\$ J. COD IN CALIBRATION 0/T Requested By Total System - Hours Operation for Client 2A 0/T Requested By Total System - Hours Operation for Client 2A From To Hours Lost Reason(s)		· ·		IOF	PERATI					
O/T Requested By Total System - Hours Operation for Client 2h 15 m LOST TIME From To Hours Lost Reason(s) I I I I I I I I I I I I I I I I I I	Time On Ti	ime Off	Request				ed For			
O/T Requested By Total System - Hours Operation for Client 2h 15 m LOST TIME From To Hours Lost Reason(s) I I I I I I I I I I I I I I I I I I	1000 12	15	J. GOOT			Cou	RADE	· · · · · · · · · · · · · · · · · · ·		
I Construct Hours Operation for Client 26 15 LOST TIME From To Hours Lost Reason(s) Perty H. BRIDGES							SIGHTION	/		
I Construct Hours Operation for Client 26 15 LOST TIME From To Hours Lost Reason(s) Perty H. BRIDGES	-									
I Construct Hours Operation for Client 26 15 LOST TIME From To Hours Lost Reason(s) Perty H. BRIDGES				•				<u> </u>		
LOST TIME From To Hours Lost Reason(s) af Operations Log & Remarks IPQP - 12.15 CALISBATION AS RED CALIBRATION LOGS STATIONS BEING DG T 1900 MOB OPP & EQUIPMENT ABOARD "EPOCH" COMMENCE INSTICATION COMMENCE INSTICATION	O/T Requested By		· ·			Total Syste				
From To Hours Lost Reason(s) Prom To Hours Lost Reason(s) Prom Prom Provide Station Provided Station Provi			•		LOST		an - Hours Operat	ion for Clie	ent 2	h 15m
A Hoggart A Hoggart Party H. BRIDGES	From	Го	Hours Lost				Reason(s)	· ·		
1000-1215 CALIBRATION AS PER CALIBRATION LOSS STATIONES BEING BET 1900 MOB OPP & EQUIPMENT ABOARD "EPOCH" COMMENCE MISTICATION										
1000-1215 CALIBRATION AS PER CALIBRATION LOSS STATIONES BEING BET 1900 MOB OPP & EQUIPMENT ABOARD "EPOCH" COMMENCE MISTICATION			,V							
1000-1215 CALIBRATION AS PER CALIBRATION LOSS STATIONES BEING BET 1900 MOB OPP & EQUIPMENT ABOARD "EPOCH" COMMENCE MISTICATION			4							
1000-1215 CALIBRATION AS PER CALIBRATION LOSS STATIONES BEING BET 1900 MOB OPP & EQUIPMENT ABOARD "EPOCH" COMMENCE MISTICATION										
1000-1215 CALIBRATION AS PER CALIBRATION LOSS STATIONES BEING BET 1900 MOB OPP & EQUIPMENT ABOARD "EPOCH" COMMENCE MISTICATION	rief Operations I on & Rea	narke		L				· · · · · · · · · · · · · · · · · · ·		
STATIONES BEING BET 1900 MOB OPP & EQUIPMENT ABOARD "EPOCH" COMMENCE INSTICATION KSTICATION A. HOGGART Party H. BRIDGES	1000 -	1215			 T/0, 1		2-0 -	•••••	•••••	
1900 MOB OPP & EQUIPMENT ABOARD "EPOCH" CommEnce INSTIGATION		•••••	· · · · · · · · · · · · · · · · · · ·	09/5/2:			CALIS	BRATI	<u>٩٨٦</u>	Logs
1900 MOB OPP & EQUIPMENT ABOARD "EPOCH" CommEnce INSTIGATION	579	TIDN	15 Ba	FINC	•••••	BGT			••••••	
A. HOGGARJ Party Chief H. BRIDGES		•					• • • • • • • • • • • • • • • • • • • •	• • • • • • • • • • • • • • • •	•••••••••••	
A. HOGGARJ Party Chief H. BRIDGES	19.00 M	08 0	PP 9	Equ	.Pm	ent A	BOARD	" =Po	C.H (·····
e A. Hoggart Hoggarty H. BRIDGES		Com	MENCE		IN.S.T.	ication	t			** ** ** ** ** *** *** ***
e A. Hoggart Hoggarty H. BRIDGES			••••••	•••••	•••••••••		*****			
e A. HOGGART Party H. BRIDGES	• • • • • • • • • • • • • • • • • • • •	••••							••••••	••••••••••••••••••
Party Chief H· BRIDGES		•••••		••••••••••	• • • • • • • • • • • •	••••••	•••••••••••••••••••	••••••••••	••••••	
Party Chief H· BRIDGES	*****	• • • • • • • • • • • • • • • •	••••••••••••••••••••••••••	••••••	••••••	•••••		••••••••••••••	•• •• •• • • • • •	
Party Chief H· BRIDGES		*************		•••••••	•••••••	********************			•••••••••	************
Party Chief H· BRIDGES	e	· ·						-		
Chief H. DERDEES	A.	Horg	ART					-		· · ·
N-1A SEE INSTRUCTIONS ON REVERSE	•••••••••••••••••••••••••••••••••••••••		••••••	Pa Cł	orty Dief	H. BRI	DEFE			
	N-1A	•	SEE INST	RUCTIC	ONS ON	REVERSE		*****	•••••	••••••
	-									· ·
			• ·							
	— 						e de la composition d			
		general de la Regel de traj		· · ·						. Wa

OFFSHORE NAVIGATION INC. MAXIRAN DAILY OPERATIONS LOG												
Part G		-					· · · ·	lient arty C		NE 1101		
Pect P1419 Date DEC 1874 1982 Boat DIAMOND M EPOCH Number SELENE Nº 1 Number OF Number SELENE Nº 1 Geophysical Company PHILLIPS Frequency 7840 KHZ												
Company Company HILCITS Frequency												
Mobile	FREQUEN		INTERROGATOR MONITOR AMPLIF						IER ANTENNA SYSTEM			
ation	441 M	HZ	009	009 041 073						WHIP		
BASE STATIONS Position Operator Frequency Beacon Control Box Amplifier Code / 2 y												
										5/ 5.003		
=NIG	OFF	<u>s</u> .	haved	229 MHZ 064 122 229 MHZ 067 077				016 3 5.003				
	NRAN	. C.	WEUS	\$29		006	040	037		3/5.003		
				7			······			7		
		1		0	PERAT							
Time	On T	ime Off	Reques	ted By	<u>.</u> .	System Us						
140	0	400	J. GO	0011	ч	Ri	E POSIT	10×11	~~			
•												
			· · · · · ·									
					•				1			
O/T Re	equested By				1.05	·····	em - Hours Opera			IUN Om		
From	T	То	Hours Lost	T		TTIME	Reason(s)					
			I.V									
			P	4								
			•									
ief Ope	rations Log & R	emarks										
			COMP					TIAN	•			
17.0	20 k	LADI.C	CHEC	K	$\omega/$	STATIONS	6 755	0 Fa	•••••	ORIGINAL		
	SEACC SEACC	MABE.	MGW M ON		- 5C	PERATE		NALS		<u> </u>		
		•										
170	O CH	ск		/	N.=./	59.481 -	S = 94.366	C=	106	.101		
-												
183	1830 CHECK 3 WAY N= 159.508 S= 94.431 C= 106.141											
2400 PULLING ANGITORS												
	· ·			•								
wobile	<u></u>	Δ	4									
Operators												
Form N-1A SEE INSTRUCTIONS ON REVERSE												
				. •		н 						
		•										
1. A.								1				

	•			-			IGATION IN PERATIONS				•
Project Number	P1419	Date	DEC				• ·		Client Party	ELGI	VE Nº I
Geophysic Company	ai 				Oil Com	p a ny	PitiLIPS		Frequency		40 K1+z
Country				ci Vic / Pi					Interval	<u> </u>	
Mebile Section		QUENC		INTERROGA	TOR				IFIER		
3 1011	44	I MI	12	009	· 8	ASE ST/	ATIONS		73	14	рию
F	Position			Operator	_	iency	Beacon	Control B	ox Ampl	ifier	Code Dy
NIGH	TOUT	~	Ę.	SMITH	229	THM	064	122	03	5	5/5.003
				VALSH	\$29	1	067	077	01	۵	3/5.003
				WELLS	229	NHZ	006	040	03	3	1/5.003
			•		7					-	
						PERATI	NG TIME		***		
Time	On	Ti	me Off	Reque	sted By		System U				
00	01_	21	100	J. Go	DDIN	/	Rid	- Pos	TIONING	, r	
						. <u>.</u>					
		<u> </u>									
				·		•					
р/т я	Requested	ј Ву		<u></u>			Total Syst	em - Hours C	Operation for (lient	241
						LOST	TIME				
From	From To Hours Lost Reason(s)										
		 		+	·						
			· .								
 		.									
	•	<u> </u>		<u> </u>					· · · · · ·		
B f Op	erations l	Log & Re	marks .	0001	ب	AITIA	1 G OA	י הפי	ATHER		••••••••••
	••••••	P		e Rai		C				••••••	
		GIL	0 D.1	C LAI	210	<u> </u>	£.K.S		••••••	• • • • • • • • • •	••••••
120	\sim	Сна		3 WAY	· N	= 15	9. <i>5</i> 05	s=94.L	10 C	= 101	4.120
				7							
							• • • • • • • • • • • • • • • • • • • •		••••••	••••	
	20	<u></u>	<u>AITI</u>	NG ON	L).GA.7	HER		••••••	••••	
			•••••	•••••••••••••••••••••••••••••••••••••••		••••••	••••••	•		•••••	•••••••
•••		1 	•••••				••••••••••	••••••	•••••••		
•••				,			• • • • • • • • • • • • • • • • • • • •				•
· ·		••••••••••••••••••••••••••••••••••••••	*********	••• ••• • • • • • • • • • • • • • • •							
Mobile				• .	<u></u>			<u>.</u>			
Operator	rs	<u>A</u> .	Hat	GART	•••••			• •			
	••••••					Chief		3RIDGE	5		
Form N-	1A	. ئ	•	SEE II	NSTRUC	CTIONS	ON REVERSE	n presentan north offer days of T			
				· · · · ·							
·					ju - sejt	u de cara					
	•	·									
			-						· · · · · · · · · · · · · · · · · · ·		

•			OFF				TION IN				
Project P1419	Date	DEL	9-TH 1000		D .0			· · · · · · · · · · · · · · · · · · ·	lient arty umber, adio	sele	NE NºI
Country AUSTAQ				Ξ	•			F.	RECILIEDCV .		
			INTERROGAT	OR	St	epbac MONI	<u>k</u> TOR	AMPLIFIE	R	ANTI	ENNA SYSTEM
	1 MH		009			OL		073		L	SHIP
				· B	ASE ST						Code by
Position			Operator		Jency	Be	acon	Control Box	Ampli		
NICHTOL	ァー	_ <u>G</u>	Smith		MHZ		<u> 264</u>	122	03		5/ 5.003
ACOMBE	OFF	<u>S.</u>	WALSH		MUZ)67	077	01		3/5.003
CONRAN O	off_	<u>G</u> .	WEUS_	<u>429</u>	MHZ	C	206	040	03	55	1/5003
			- -								· · · · · · · · · · · · · · · · · · ·
	<u></u>	0//	Reques		DPERAT		TIME System Us	sed For			
Time On		ne Off						Positic		2	
0001	20	200	J. 600	DI/	V		Kig	- FOSINC		<u> </u>	
								• • • • • • • • • • • • •			
							T	tem - Hours Opera	tion for (lient	20h Om
O/T Requested	Ву					ат ті		tem - Hours Opera			
- Erom		<u>Го</u>	Hours Lost		LUs	51 11		Reason(s)			
From 10 Hours Lost											
			+-12								
		<u></u>	- p				<u></u>				
				- 	· ·						
Lg	<u> </u>			<u> </u>	T 1.6	~	ON	A TEATHE	R		•••••••
	10-0	7	31 HELLI	сюP	TER	Pi	L0T	THAT AN	ITENN	A	nust BE G
	Mod	GD	7	-00	ų	ا برا	y A	- Press	ত 1	-	6
-											
2000	5	تحدن	RE ST	9710	NS.		for T	THE MI	С НТ		• • • • • • • • • • • • • • • • • • • •
								*******			• • • • • • • • • • • • • • • • • • • •
2400	••••••	ω_{ℓ}	1)71~/\$-	ON.		. T = 4	17.17.G/S			•••••	· · · · · · · · · · · · · · · · · · ·
	•••••		• • • • • • • • • • • • • • • • • • • •		•••	• • • • • • •					
•••••	•••••										
·····							****	•		• • • • • • • • • • •	
			• .								
Mobile	<u></u>										
perators			A. Hou	ię M.K.	_A. Part	Y	. ц	BRIDGE	<u>د</u>		
Form N-1A			SEE	NSTR	Chi UCTION	et IS ON	REVERS			• • • • • • • • • • •	
									. 	•.	• • • •••
1							• •				
	an a										
						• • •				9	

			- • •			VIGATION I					
-	Date	Dec	21 ⁵⁷ 1982	Boat	Dia	moria M	GPOCH	client arty NumberS Radio) GLC	WG Nº J	
Country QUSTE		Area/	J. 10.00	Com;	oanγt	HILLIPS	F	requency .		LO KHZ	
			INTERROGAT			MONITOR	AMPLIFIE			ENNA SYSTEM	
	il m	HZ	009		(241	073	,	L	JHIP	
						ATIONS			, <u> </u>		
Position			Operator	Frequ		Beacon	Control Box	Ampli		Code/Dy	
NIGITON				429		064	122	03		5/ 5.003	
SALOMUE		-		429		067	077	<u> </u>		7	
CONRAN 0	FF_	G .	WELLS	44	MHZ	006	040		33	1/ 5.003	
Time On	Ti	me Off	Reques		PERAI	System U	sed For				
	1000 2400 J. GODDINI KIG POSITIONING										
			· · · · ·				· · · · · · · · · · · · · · · · · · ·				
D/T Requested	R.v.				<u> </u>	Total Sys	tem • Hours Opera	tion for C	lient	14hr. Om	
·					LOS	TTIME					
From											
			Ca		-						
						-	•				
B of Operations I	00 & Be	marks	0001		Wp	TING	on h	EATH	IER		
0800	S	TNS.		RAD	10	STAND	<u>sy</u>				
	•						.				
			OBILE !				AFT KAIL	of A	<u>cco</u>	moDA 7101	
<u></u>		277	IN O	PER	-470	<u> </u>	· · · · · · · · · · · · · · · · · · ·		•••••	•••••	
1015	7.4 <i>7.1</i>	······	3 WAY	N=	159	7.528 3	5 = 94.461	=2	106	· 152	
4600	21160	.К	3 WAY UP	N =	159	• 293	5= 91.173	C	= 10	6.118	
···	Pic	KING	UP	B N	<u>ich</u>	<u>rs</u>				••••••••••••	
			•••				• • • • • • • • • • • • • • • • • • • •			••••••	
2400	LEVA	RING P	S.I.Cr	1-01	- Mova	F	•••••		••••••••••	
			• •	<u>.</u>							
Mobile Operators			A. HOGGA	RT	••		•				
					Party	Н. 1	BRIDGES				
Form N-1A			SEE IN	ISTRU	CTIONS	ON REVERSE					
	···· - ··										
	•	· · · · · · · · · · · · · · · · · · ·	••••••••••••••••••••••••••••••••••••••		•						
								· · · · ·			
	، این د 						-				

.

	•			MAXIR	AN DAI	LY OPE	ATION IN	LOG	lient	
			N 4 -	AJ ND ION		D.o	M	EPOCH N	arty Jumber 524	GNE NºI
ect C.	1419	Date .	VEC	<u>, , , , , , , , , , , , , , , , , , , </u>	Cil	PL PL	2011.1PC	F	adio -	7860 KHZ
hysical lany	*				Compa	ny¥5	~	S AMPLIEIE	hot Point	
ntrvA.	USTR	คมА.	Prospect	Vie/Pi		Stepb	NITOR	AMPLIFIE	RA	NTENNA SYSTEM
oile		UENCY		INTERROGA				073		WHIP
ation	հկ	1 14	1+2	009	<u></u>	O4 SE STAT		1 073		,
				Operator	Freque		Beacon	Control Box	Amplifier	Code Dy
	sition						011	122	035	5/5.003
NI GH	TOU	7		MITH	429/		064	077	016	
Com	BE_C	off	<u>9. L</u>	JALSH	429-		067			
ONRA	AN 0	FF_	<u>G.</u>	JELS	429.	JHZ	006	040	033	5 7 5.003
										Ľ
					OF	ERATIN				
Time (On 1	Ťi	me Off	Reque	sted By		System U	sed For		-
	1	91	100	J. 600	>DIA/		R	c Posi	TIONIA	16-
00	01									
										•
.				· · · · ·						
						·				. 01.1
D/T Re	equested	Ву					Total Sys	tem - Hours Oper	ation for Clier	11 24 1
						LOST -	TIME			-
From			То	Hours Lost	·	•		Reason(s)		
				1 .1						
•••••••••		· ·								
				N						
:. 			•						•	
								0.0		
Brief Ope	erations L	.og & R	emarks 🤆	2001	PRE	PARI	NG	<u>K1</u> G]
PO1	.5	<u>م</u>	mme	FAILE	Tow		<u>a N</u> E	w Loe	.14/10/~	
080	5	AN!	<u>u1013</u>	# 7	PR	offe	P_{-}	1000 FJ		COCATION) -
100	> F!	<u> 1 </u>	SHA	PULD 11A	VE T	BEEN	AT A	9	<u>.</u>	ACCOMODATE
<u> </u>	00	FT	OF	CHAIN	••••••		•••••••			
				••••••						
			SGIT	IN C	HNG	_1 <i>-10</i> 1	\leq	•••••		••••• ••••••••••••••••••••••••••••••••
				•••••••	• • • • • • • • • • • • • • • • • • • •	•••••		••••••	• • • • • • • • • • • • • • • • • • • •	
	<u> </u>			••••••		••••••		••••••••••••••••		•••••••••••• <u>•</u> •••••••••••••••
		••••••		• _		••••••				
400		Se7	TING	ANC	HAR	5				
		•		•	•		•		•	
Mobile				11			•			
perato	rs	•• •• •••	<i>F</i>	House	1 R.T	 Party		_		
						Chief		BRIDGES		••••••
orm N	-1A			SEE	INSTRU	CTIONS	ON REVERS	SE		•
	n or i y je		•		n a na na na Na la Maria Jacog	····	•	÷.		
		· · ·	•				•			

· ·			OFF MAXIRA							,		
Geophysical			2.3 RD 1982	Boat Oil	Die	амон Рни	D M	EPOCIH	Frequency	78	40 KHZ	
Cantry AUST	ZALIA	Area/ Prospe	VIC /PIS		S	Stepback .	· ··· · · · · · · · · · · · · · · · ·		Shot Point Interval			
the second s	EQUENC		INTERROGAT			MONITO		AMPLIFIE	R	ANT	ENNA SYSTEM	
stion . 41	4 14	1HZ	009			041		073		<u> </u>	JHIP	
Position			Operator	. B/ Frequ		TATION Beaco		Control Box	Amplif	ier	Code Dy	
								122	039		5/ 6.003	
NIGHT OUT		1	SMITH	4291				077	016		3/5.003	
SEACOMBE				429,					03		1/5.003	
CONRAN	<u>off</u>	<u> .</u> 1	JELLS	4291	142	00	2	040		5	1/ 3:003	
			·			•			<u> </u>			
	<u>ا_ر ا</u>		Reques		PERA		ME /stem Use	ed For				
Time On		me Off										
2001	21	+00	J. 600	DIA	1		KIC	ROSIT	TONIN	G-		
									. • 			
			· · · ·									
					•							
O/T Requeste	d By					Т	otal Syste	em - Hours Operation	ation for Cl	ient	24 h	
					LOS	ST TIME					· · · · · · · · · · · · · · · · · · ·	
From	From To Hours Lost Reason(s)											
			2									
								•				
				 e /			D	HORS				
E of Operations	Log & Re	ernarks .	0001 Beace						······			
-	Con	DAN.	AMP	n 37		a	ч. Т		.	•••••		
1940 1950	P	<u> </u>	174.635	9.0.0 S =)·87/		94.051	ETOD.S	5. 2	8m@107°	
1945	POSN		174.633	s =	IDO		C:	= 94.075,	E ToD:	<u>s. 2</u>	8m@055°	
. <i>1</i>									•			
2400		SETT	TING A	~	I. e. R.	.s	•					
										••••••	•••••	
							• • • • • • • • • • • • •			••••••	••••••	
											•••••••••••••••••••••••••••••••••••••••	
	• • • • • • • • • • • •				••••		• • • • • • • • • • • •				••••••	
•••••	• •• • • • • • • • • • • •	• • • • • • • • • • • • •			• • • • • • • •	•••••	•••••					
				•	•							
Mobile			<u> </u>									
Operators			A. Ho	ፍርብ	Part				· ·			
		••••			Chie	ef		ζιρέξε		•••••	••••••	
Form N-1A			· SEE IN	NSTRU(TION	IS ON RE	VERSE		÷.			
							• •	.				
								•			•	
		Ъ.	2	· · · · ·								
				· .								

OFFSHORE NAVIGATION INC. MAXIRAN DAILY OPERATIONS LOG

.

NIGHTOUT G. SMITH 429MHZ 064 EACOMBE OFF S. WALSH 429MHZ 067 CONRAN OFF G. WELLS 429MHZ 067 OPERATING TIME Time On Time Off Requested By System Used Fo OPERATING TIME Time On J. GOODINI RIG D/T Requested By Total System - H LOST TIME	AMPLIFIER 073 ntrol Box 122 077 073	Amplifier 035 016 032	840 KHエ NTENNA SYSTEM いけいで Code/D						
AVERALIA Area/ Prospect VIC/PI8 Stepback police FREQUENCY INTERROGATOR MONITOR U4/ MHZ 009 04/ BASE STATIONS Position Operator Frequency Beacon Cor NIGHTOUT G. SMITH 429 MHZ 064 1 EACOMBE OFF S. WALSH 429 MHZ 067 0 CONRAN OFF G. WELLS 429 MHZ 067 0 OPERATING TIME Time On Time Off Requested By System Used Fo OPERATING TIME Time On Time Off Requested By System Used Fo OPERATING TIME Time On Time Off Requested By System Used Fo OPERATING TIME Total System - H LOST TIME	AMPLIFIER 073 ntrol Box 122 077 122 077 122 077 077 077 077 077 077 077 0	Image: constraint of the second sec	NTENNA SYSTEM WHIP Code/D 5/ 5.00 3/ 5.003						
Pobile FREQUENCY INTERROGATOR MONITOR Lunch Lunch Lunch Data Duil BASE STATIONS Position Operator Frequency Beacon Corr NIGHTOUT G. Smitth 429mHz 064 Internet of the secon Corr NIGHTOUT G. Smitth 429mHz 067 Corr Sation OFF S. WALSH 429mHz 067 Corr Sation OFF G. WELLS 429mHz 067 Corr OPERATING TIME Time On Time Off Requested By System Used Fo D/T Requested By Total System - H LOST TIME	AMPLIFIER 073 ntrol Box 122 077 077	Amplifier 035 016 032	WHIP Code/DJ 5/5.003						
Dille FREQUENCY INTERROGATOR MONITOR Lation Lul / MHZ OO9 Ou1 BASE STATIONS Position Operator Frequency Beacon Corr VIGHTOUT G. SMITH 429mHZ O64 M SALE OFF S. WALS H 429mHZ O64 M SALOMBE OFF G. WELLS 429mHZ O67 C CONRAN OFF G. WELLS 429mHZ O67 C ONRAN OFF G. WELLS 429mHZ O10 C ONRAN OFF G. WELLS 429mHZ O10 C ONRAN OFF G. WELLS 429mHZ O10 C D/T Requested By Total System - H LOST TIME LOST TIME	AMPLIFIER 073 ntrol Box 122 077 077	Amplifier 035 016 032	WHIP Code/DJ 5/5.003						
BASE STATIONS Position Operator Frequency Beacon Cor NIGHTOUT G. SMITH 429MHZ 064 I EACOMBG OFF S. WALSH 429MHZ 067 C ONRAN OFF G. WELLS 429MHZ 067 C OPERATING TIME Time On Time Off Requested By System Used Fo OPERATING TIME Time On J. 2400 J. GOODIN RIG D/T Requested By Total System - H LOST TIME	ntrol Box 122 277 240	Amplifier 035 016 032	Code/D 5/ 5.00 3/ 5.003						
BASE STATIONS Position Operator Frequency Beacon Cor VIGHTOUT G. SMITH 429MHZ 064 I EACOMBE OFF S. WALSH 429MHZ 067 C ONRAN OFF G. WELLS 429MHZ 067 C OPERATING TIME Time On Time Off Requested By System Used Fo OPERATING TIME Time On J. GOODINI RIG D/T Requested By Total System - H LOST TIME	ntrol Box 122 277 240	035 016 032	5/5.00						
IGHTOUT G. SMITH 429mHz 064 1 EACOMBE OFF S. WALSH 429mHz 067 0 ONRAN OFF G. WELLS 429mHz 010 0 OPERATING TIME Time Off Requested By System Used Fo OOOI 2400 J. GOOIN RIG D/T Requested By Total System - H LOST TIME	122 077 040	035 016 032	5/5.00						
EACOMBE OFF S. WALSH 429MHZ 067 C ONRAN OFF G. WELLS 429MHZ 010 C OPERATING TIME Time On Time Off Requested By System Used Fo 0001 2400 J. GOODIN RIG D/T Requested By Total System - H LOST TIME	240 r	016	3/5.003						
EACOMBE OFF S. WALSH 429MHZ 067 C ONRAN OFF G. WELLS 429MHZ 010 C OPERATING TIME Time On Time Off Requested By System Used Fo 0001 2400 J. GOODIN RIG D/T Requested By Total System - H LOST TIME	540 	032							
OPERATING TIME Time On Time Off Requested By System Used Fo OOO 2400 J. GOODIN RIG D/T Requested By Total System - H LOST TIME	or		1/5.003						
OPERATING TIME Time On Time Off Requested By System Used Fo OOO 2400 J. GOODIN RIG D/T Requested By Total System - H LOST TIME	or	ONIN	<u> </u>						
Time On Time Off Requested By System Used Fo OOO1 2400 J · GOODINI RIG D/T Requested By Total System - H LOST TIME		ONIN							
Time On Time Off Requested By System Used Fo OOO1 2400 J · GOODIN RIG D/T Requested By Total System - H LOST TIME		ONIN	<u></u>						
D/T Requested By Total System - H LOST TIME	Positi	ονιν							
D/T Requested By Total System - H LOST TIME			C						
LOST TIME			¥						
LOST TIME			·						
LOST TIME									
LOST TIME									
	lours Operation	n for Client	124 h						
	·	- <u></u>							
From To Hours Lost Re	eason(s)	· · · . · . ·							
rief Operations Log & Remarks	LS								

700 WEATHER BAD SIGNALS IFFY C	HANKE I	NOB14	ANTENNA						
TA QUAD L.P.LS DELAY NOW S	.008 0/	v au	STATIONS						
ANCHORS OK									
P830 POSN N= 174.618 5=100.865 C=94	.090 FE	TODS	, 28, (2) 10						
	<u> </u>	••••••							
1900 POSN N= 124.622 5=100.888 C=	74.097	A TO	J.S. 28, @2						
DIAMOND M PREPARING TO DRILL	- Sign	IALS	NOT GOOD						
ENOUGH TO GET GOOD FINA	105	<u>N.</u> ,	• • • • • • • • • • • • • • • • • • • •						
		•••••	•••••••						
erators A. HOGGART		•							
Party H. BRI	DEFE								
rm N-1A SEE INSTRUCTIONS ON REVERSE	<u>vse></u>	••••••	•••••						

•						GATION IN			¢	
ect PJL	J.9 Date	DGC	26 1982	Boat	DIAM	ond M	EPOCH	Client Party Number.SE Radio	<u>селе Nº I</u> 7840 Кнz	
		Area/	ci Vic JPI	Comp	any	MILLIF:		Frequency	F840 15HZ	
	REQUENC		INTERROGAT			NITOR	AMPLIFI	ER	ANTENNA SYSTEM	
		HZ	009		01	41	073	73 WHIP		
			Operator	. BA	SE STAT	TIONS Beacon	Control Box	Amplifie	er Code/Dy	
Positic		0	Operator				122	035		
CHTOL		1	SMITH WALSH		HZ O		077	016		
			WELLS	1			040	03		
		I		IOF	PERATIN	G TIME	l	1		
Time On	<u>т</u>	me Off	Reques	ted By	<u>.</u> .	System U	sed For			
0001	24	00	J. 600	Dir		Ric	Posit	TIONIN	G	
						4				
· · ·			· · · · ·							
				. <u></u>	•					
D/T Reques	sted By						tem - Hours Oper	ation for Clie	ent 24 L	
From	- 1	То	Hours Lost	T	LOST 1		Reason(s)			
									<u> </u>	
	· · ·		11					:		
			4							
								•		
ef Operatio	ns Log & Re	marks	0001	\$ <i>6</i> 71	ring.	ANC	HORS			
	•		-				·			
<u> 800</u>	Pesn	. <u>N</u>	174.606	<u>S</u> .=	100.	860 0	= 94.086	Æ To I). 5. 28 ~ Q106	
		••••••			••••••••••••••••••••••••••••••••••••••	• • • • • • • • • • • • • • • • •		••••••••••••••••••••••••••••••••••••••	• • • • • • • • • • • • • • • • • • • •	
		••••••		• • • • • • • • • • • • • • • • • • •		·····			••••••••••••••••	
2400	54	ettine	4 ANG	lors				•••••		
			•			• • • • • • • • • • • • • • • • •			••••••••••••••	
	•••••	•••••	••••••		•••••••••••••••••			••••••	*****	
		••••••	·····	· · · · · · · · · · · · · · · · · · ·	••••••••••••••••••••••••••••••••••••••	••••••	•••••••••••	••••••	•••••••••••••••••	
	••••••								••••••	
		•	•	· .	•					
obile		^	.1	0-						
perators			HokeA		Party	.1 7=	20.06-00			
 orm N-1A	••••••	••••••••••••	SEE IN	STRUC	Chief TIONS OF	<i>H.</i> /2 N REVERSE	RIDGES.		••••••	
•	-		· · · · · · · · · · · · · · · · · · ·							
		• • • •								
	ا محمد من المحمد ال محمد المحمد ال			en i te giti e	-1		•	°27× •		
				•				·· .		
				an a				· •		

						VIGATION IN						
Protect P.4.19 Rubber	Date	DEC		2 Boat	Du	amond [1. <i>EPour</i>	client Jarty NumberS.C. Radio	ELGNE Nº 1.			
Company		Area/	V. 100	Comp	oany	HILLIPS	F 8	requency	7840 KHZ			
			INTERROGAT				AMPLIFIE		ANTENNA SYSTEM			
Station 441	MH	2	009			74 l	073		WHTP-			
Position	1		Operator	B. Frequ		RATIONS Beacon	Control Box	Amplifi	er Code			
AGHTOUT	-	ſ.,	Smitit			064	122	035				
SEACOMBE				429			077	016				
C NRAN C				429,	1	010	040	031				
	,			0	PERAT	TING TIME						
Time On	Tir	ne Off	Request	ted By		System Us						
001 2400 J. GOODIN RIG POSITIONING												
						· · ·						
							· ·					
O/T Requested	Ву			· ·		Total Syst	em - Hours Opera	tion for Clie	ent 24 L			
	LOST TIME Form To Hours Lost Proceed(s)											
From	rom To Hours Lost Reason(s)											
			N	+								
			<u> </u>	1	•	•						
Br Operations L	og & Rer	narks	•									
0700		<u></u>	MALS	57	<u></u>	IFFY	CHAN	çt h	VOBILE			
AMP	To. Pos	/ / / / z	· 174.114	3	- 102	No CH	94.099 A	29	5, 28 Q 095 °			
								•				
WAT	TER	<u> </u>	FAPTH	For	NHD	To Be	- 837					
· · · · · · · · · · · · · · · · · · ·	<u> </u>			· · · · · · · · · · · · · · · · · · ·			••••••					
•••	<i>V</i> .r	∖ ^??ø.∟∕	D.M.		.اسلسا.	L.G	••••••••••••••••••		· · · · · · · · · · · · · · · · · · ·			
····		· · · · · · · · · · · · · · · · · · ·			••••••	·····	•••••••••••••••••••	••••••	••••••			
	•• ••• • • • • • • •			••••••			••••••					
••••••••••••••••••••••••••••••••••••••			· · · · · · · · · · · · · · · · · · ·	••••••••••	••••••	·····	•••••					
Me ile			1									
Operators		A.	HOGGART	T	Party	. 1						
Form N-1A	, starour	•••••••••••••••••••••••••••••••••••••••	SEE IN	STRUC	Chief	H. 13 P	210455					
					-	• • • •						
	•											

•	•						GATION IN					
				27" 1982	Boat	DIAM	M. Gua	EPOCH	Client Party Number	ELENE Nº 1		
Genehysics Company			Area/	Vie / P 18	Com	panyP	HILLIPS		requency	7840 14112		
Country .	_	EQUENC		INTERROGAT		1	DNITOR	AMPLIFIE		ANTENNA SYSTEM		
Stion		41 m		009		0		063	3 QUAD L.P.LS			
			<u> </u>		B	ASE STA						
P	Position			Operator	Frequ	Jency	Beacon	Control Box	Amplifi	ier Code / Dy		
NIGHT				5mith	42	7-1+2	064	122	03	5 5/5.008		
SACE	ombe	oFr	<u>S.</u>	JALSH		MHZ	067	077	016	5 5.008		
CONR	AN	OFF	<u>Ç.</u>	JELLS	429	MHZ	010	040	03	2 1/5.008		
		·····				PERATIN			······			
Time	On	1	me Off	Reques	ted By		System Use					
000	1	24	00	J. 600	DIN		Ric	Positi	ANNE			
												
			-									
						•						
р/т R	equeste	d By					Total Syste	em - Hours Opera	tion for Cli	ient 24h		
		- T			·	LOST	TIME			·		
From	From To Hours Lost Reason(s)											
			• 									
				<u> </u>				,,				
		<u> </u>			<u> </u>			•				
Br f Ope	erations	Log & Re	marks 🛄	<i>eea</i> ,		Amen	DM	DRILLI	₩\$			
	0	A D	••••••			~ •						
	<u> </u>	ΓΓ.Α	> %	N= 1.7.4.6	20	2093	20:87]	$\mathbf{G} = \mathbf{A} \cdot \mathbf{G} \mathbf{Y}$	7	To D.S. 28- @10		
		<u> </u>	190100					<u></u>	<u> </u>	<i>.</i>		
240/	0	Die	Amen	1D. M.	54	ETTIN	¢ 30'	CASIN	/ G	••••••••••••		
			•••••									
			•••••••		••••••					· · · · · · · · · · · · · · · · · · ·		
	•••••					••••	••••••	••••••				
	• • • • • • • • • • • •	•• ••• • • • • • • •		•••••••	• • • • • • • • • • • • • • •	· • • • • • • • • • • • • • • • • • • •	••••••••••••••••••••••	· • • • • • • • • • • • • • • • • • • •				
	• • • • • • • • • • • •		••••••		•••••							
	• • • • • • • • • • • •	•••••••••••••• •			•••••••		••••••••••••••••••••••••••••••••••••••	• • • • • • • • • • • • • • • • • • •				
A4 = = :/ -		• •	•	· · · · ·						•		
Mobile Operator:	\$			A. Hoad	LAR	-				•		
		••••••				Party Chief	H.B	RID.SES	·			
Form N-1	1A		•	SEE IN	STRUC	CTIONS O	N REVERSE	•				
						2		ting to the second second	· · · · · · · · · · · · · · · · · · ·	· · · · · · · · · · · · · · · · · · · ·		
	۰., ۲											

•		OFF	SHOR	E NAVIG	ATION IN	IC.					
۵ ۰۰۰		MAXIR	AN DA		RATIONS	LOG					
		- TH		~ ·		C P	lient arty	•	10		
Number	DateD.G	~ 28 TH 198	2. Boat	Diam	DMD M	EPOCIT N	lumber추 adio	ELEA	JG H ⁻ J		
Geophysical Company			Comp	any 17	till PS	F	requency . hot Point	784	D KHY		
		ea/ Dispect VIC / PIS									
	QUENCY	INTERROGAT	OR	MON	IITOR	AMPLIFIE	R		NNA SYSTEM		
ation 4	41 MHZ	009		0		06	3	Qu	AD (.P.L.		
- Position		Operator	Freque	ASE STATI	ONS eacon	Control Box	Ampli	fier	Code/D1/		
			1			127	03	<	5/5.008		
NI CHTOU			429		264				3/5.008		
		· WALSH	429,	-	267	077	010				
BHRAN .	OFF 4	. WELLS	4291	<u> </u>		040	03	2	1/5.008		
				PERATING							
Time On	Time O	ff Reques	ted By		System Us						
0001	1100	J Ge	SODU	ิ	1210	1 Posit	ONIN	15-			
		······	•			•			<u> </u>		
				•							
O/T Requested	Ву				Total Syst	em - Hours Operat	tion for C	lient	11 h Om		
				LOST TI	ME						
From	То	Hours Lost		•		Reason(s)					
	. •	I IV						• .			
		4					_				
	•		1.	• .			•				
	0. D	s			- A		30"	<u> </u>			
Beet Operations L	.og & nemark	s <i>999</i> 01	~).!-(!-		·/				·····		
1 00	CREW	RELEAS	6D						,,,,,,,,,,,,,,,,,,,,,,,,,,,,,,,,,,,,,,,		
							~				
	DIS	MANTLIN	<u>L-</u>								
			•••••			•					
- 1535	DEPAK	T RIG	WITH	I Eq.	I.I.M.G.	S			•••••		
•••		•••••							•••••		
	• • • • • • • • • • • • • • • • • • • •			•••••		······			•••••		
		••••••	••••••						••••••		
		••••••	-		•••••	•••••••••••••••••••••••			••••••		
·····		• • • • • • • • • • • • • • • • • • • •	•••••	······································			••••••		*****		
	· · · · · · · · · · · · · · · · · · ·		•	•							
Mobile Operators		A. Hoag	ART	· · ·							
				Party		BRIDGES	• •				
Form N-1A	••••••••••••••••••••••••••••••••••••••	SEE IN	ISTRUC	TIONS ON	REVERSE	97.12 A ABET 3	· • • • • • • • • • • • • • • • • • • •				
	e								· · · · · · · · · · · · · · · · · · ·		
		ارد. موجوع معرفی مرجوع		· · · · · · · · · · · · · · · · · · ·				•			

APPENDIX B

THE MAXIRAN RADIOPOSITIONING SYSTEM

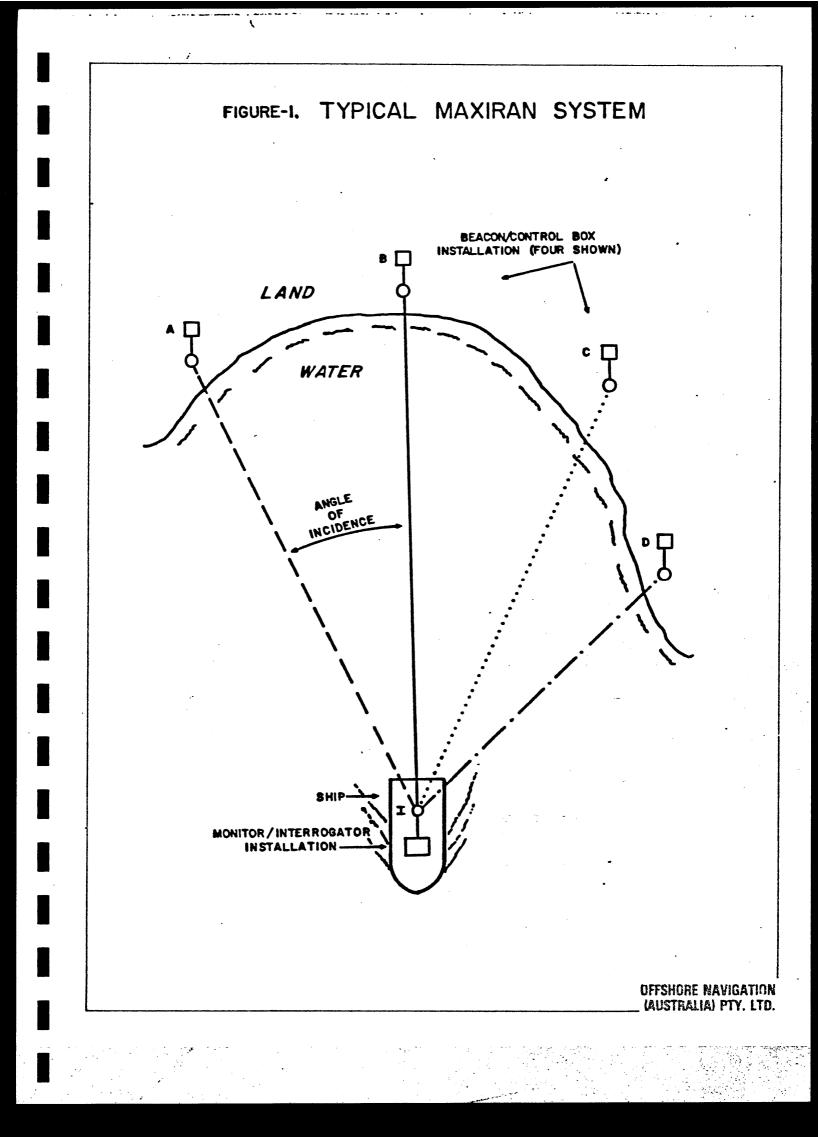
I. THE MAXIRAN RADIOPOSITIONING SYSTEM

The Maxiran Radiopositioning System is a precision electronic ranging system, capable of both manual and automatic tracking of range. It is especially useful for measuring distances across bodies of water.

The use of the Maximan requires three or more electronic installations. For the purposes of this discussion, one of these installations is assumed to be aboard a ship (see Figure 1). This installation consists of the Maxiran Monitor and Interrogator. The other installations are located onshore. Each of these installations consist of a Maximan Beacon and a Control Box. There are two or more of the Beacon Control Box installations situated at appropriate locations onshore.

In operation, the Monitor/Interrogator installation transmits a radio signal (containing a Beacon-Select code which addresses a selected Beacon) which is picked up by all of the Beacon/Control Box installations. Each Beacon decodes the received signal and decides whether the Beacon-Select code transmitted corresponds to that Beacon. If the Beacon-Select code is correct for a

> OFFSHORE NAVIGATION (AUSTRALIA) PTY, LTD.



Beacon, it responds by transmitting a radio signal reply. The Monitor measures the amount of time elapsed between the Interrogator's transmission and the received reply sent by the Beacon. Since, for all practical purposes, radio signals travel at a known speed, the time elapsed between transmission and response is a measure of the distance the radio signal travelled. The elapsed time is converted by the Monitor into distance and then displayed. Knowing the location of the land stations and the current distance from the ship to each of them, the position of the ship can be readily calculated.

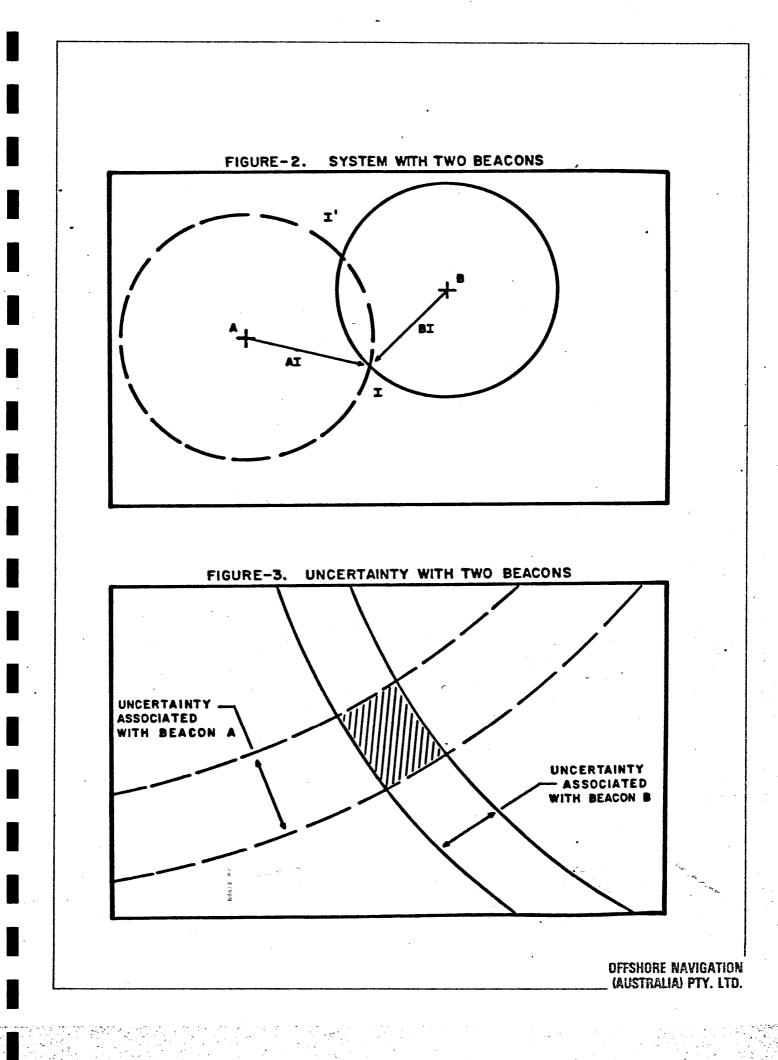
For the purposes of this discussion, let us first assume that only two Beacons are being utilized. They are the Beacons marked "A" and "B" in Figure 1. Since the distance from Beacon "A" to the Interrogator (call it distance Al), and the distance from Beacon "B" to the Interrogator (call it distance Bl) are now known (these distances are the distances displayed on the Monitor front panel), we can use some geometry to calculate the position of the ship with reference to Beacons "A" and "B".

> OFFSHORE NAVIGATION (AUSTRALIA) PTY. LTD.

As illustrated in Figure 2, the distances of Al and Bl define two intersecting circles, one with a radius of length Al centered about Beacon "A", the other with radius of length Bl centered about Beacon "B". The two circles intersect at two points (marked I and I' in Figure 2). Obviously, the ship can only be located at one of the points. Since point I' happens to be located on land, we can safely assume that the ship is located at Point I.

There is always some uncertainty associated with the exact measurements of the Beacons. This is illustrated in Figure 3. Figure 3 illustrates an enlarged view of the intersection of the circles shown in Figure 2. If the tolerance of the measurements of Beacon "B" is plusor-minus 5 meters, then the two solid lines in Figure 3 are 10 meters apart. The tolerance of the measurements of Beacon "A" should be the same as that of Beacon "B", but this is not always the case due to differences in geographical location. Under the above conditions, we only know that the ship is located somewhere in the shaded area of Figure 3.

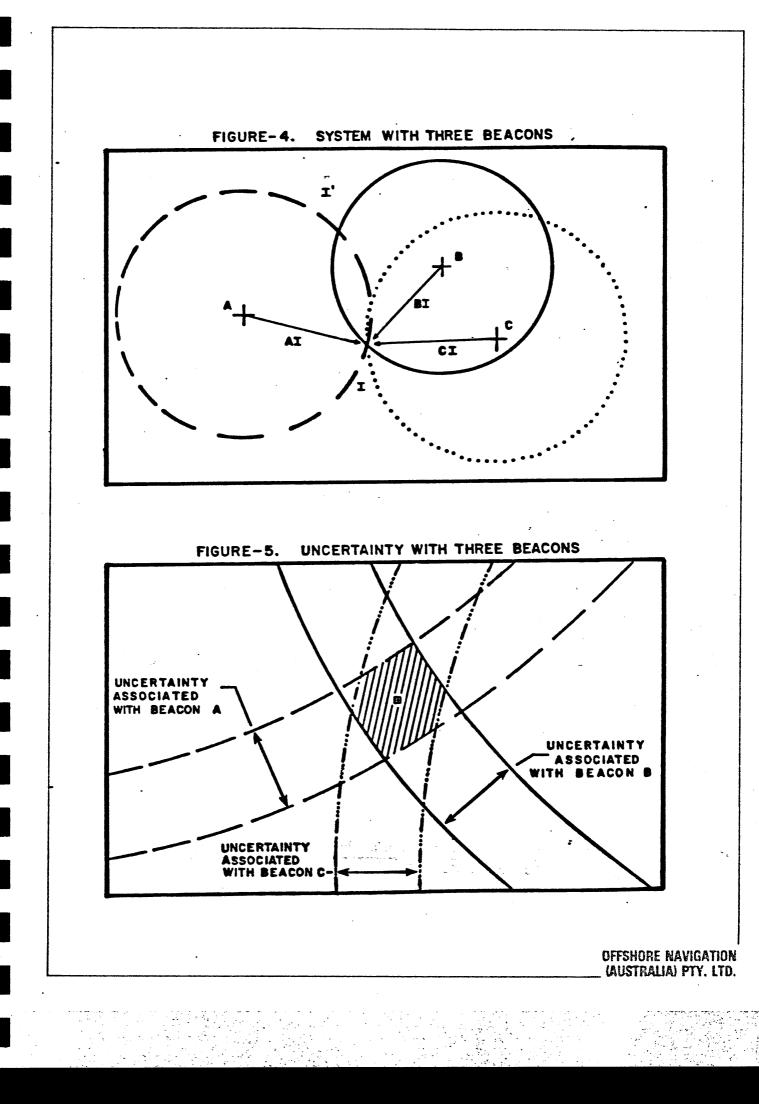
> OFFSHORE NAVIGATION (AUSTRALIA) PTY. LTD.



For the purposes of the following discussion, it is assumed that there are now three Beacons utilized. Now three circles are defined, instead of the two from the discussion above. The third distance, from Beacon "C" to the Interrogator (call it distance Cl), defines a circle of radius length CI centered about Beacon "C". The new situation is illustrated in Figure 4. Notice that with the three circles, there is only <u>one</u> location where all three circles can intersect. This eliminates the ambiguity associated with using only two Beacons. Now there is no I' to worry about. An additional advantage of using three Beacons is illustrated in Figure 5. Now the area of uncertainty has been <u>reduced</u> even though the tolerance of Beacon "C"'s measurement isn't any better than that of the other Beacons.

As the ship moves along, one or more of the Beacons may become unusable for various reasons; out of range, too small or too great an operating angle, etc. If additional Beacons are situated on shore, they may be interrogated, as desired, to greatly expand the range and usability of the system.

> OFFSHORE NAVIGATION (AUSTRALIA) PTY. LTD.



As many as three different Beacons may be selected at one time by the proper setting of the Monitor's Beacon-Select switches.

8

OFFSHORE NAVIGATION (AUSTRALIA) PTY. LTD.